Indonesia China Joint Research: Current Status

Dr. Anastasia Rita Tisiana Dwi Kuswardani Research and Development Center for Marine and Coastal Resources Agency for Marine and Fisheries Research and Development Ministry of Marine Affairs and Fisheries, the Republic of Indonesia

The History of commitment for the marine cooperation between People's Republic of China and Republic of Indonesia



- 1. The Joint Declaration between the Republic of Indonesia and the People's Republic of China on Strategic Partnership signed in Jakarta on 25th April 2005 and amended in Beijing on 23rd March 2012
- 2. Implementing Arrangement on The Development of Indonesia China Center for Ocean and Climate was signed on May 13, 2009, between AMFRD- MMAF and FIO of SOA
- 3. Protocol Amending of The MoU on Marine Cooperation which was signed on April 29, 2011 implied to extend ICCOC for the next one year.
- 4. Arrangement on The Development of Indonesia China Center for Ocean and Climate signed in Beijing on 23rd March 2012, brought the ICCOC into ministerial level of implementation.







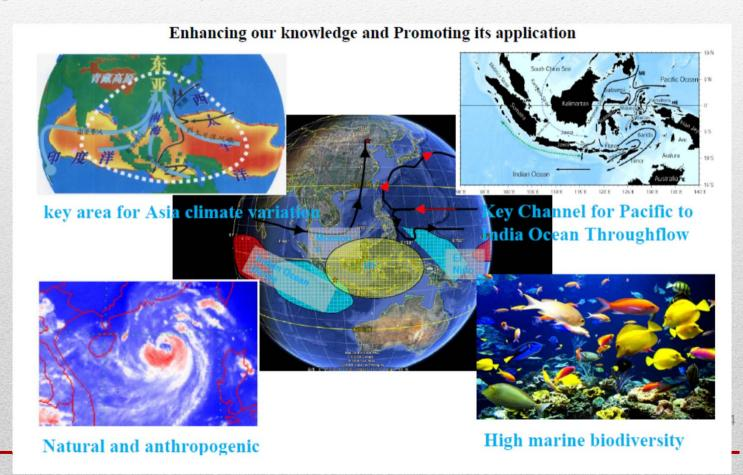
ICCOC Office Established on May 14, 2010 in Jakarta

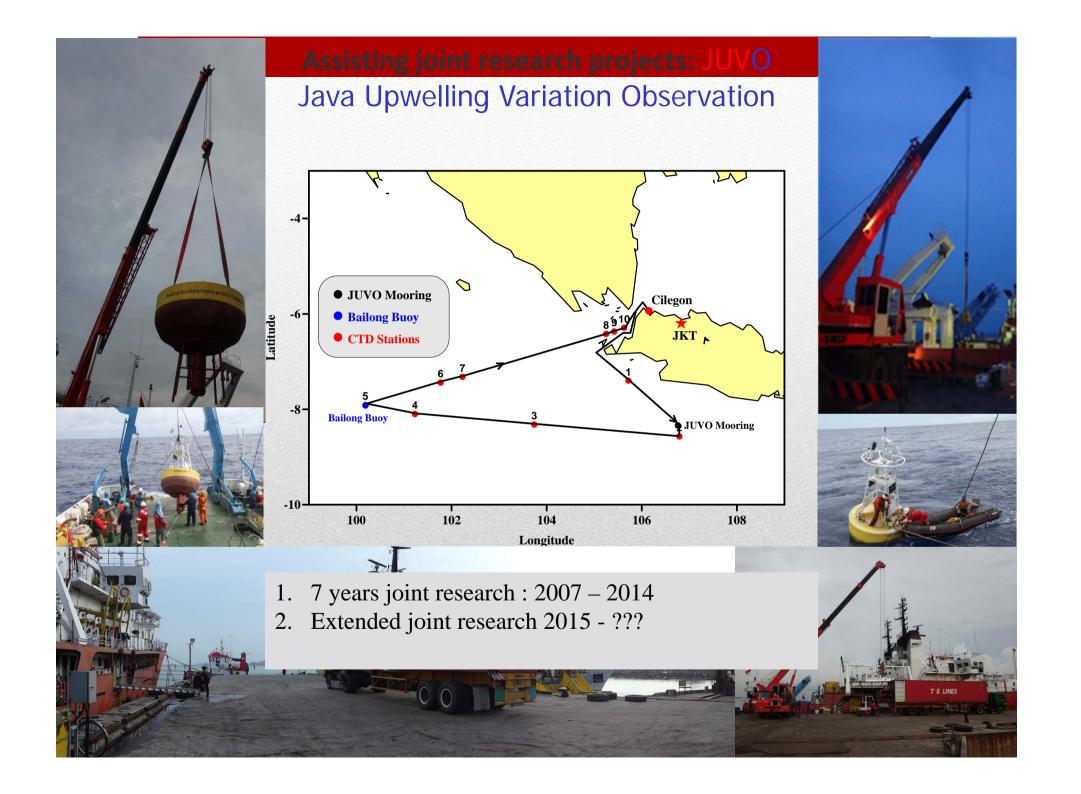
Opening Ceremony of ICCOC office





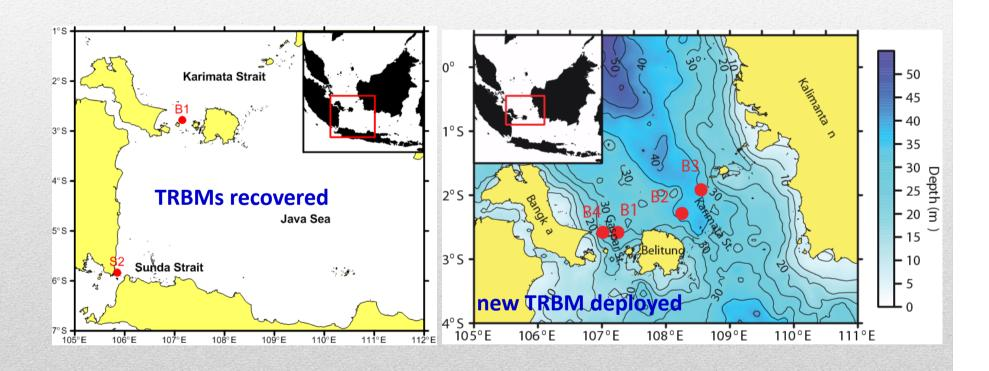
Background of Cooperation

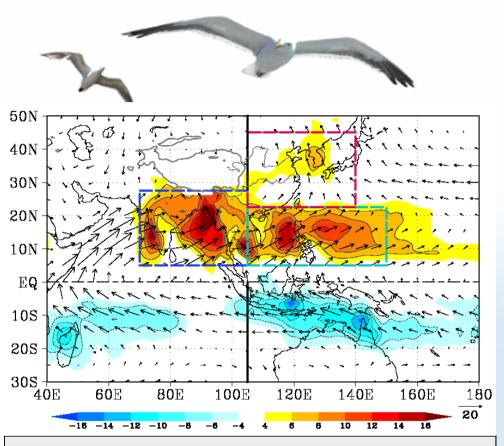




Assisting joint research projects: SITE (The South-China Sea-Indonesian Seas Transport/Exchange)

- 1. 8 years joint research: 2006 2014
- 2. Extended for 2-3 more years (2015 2017 ?)



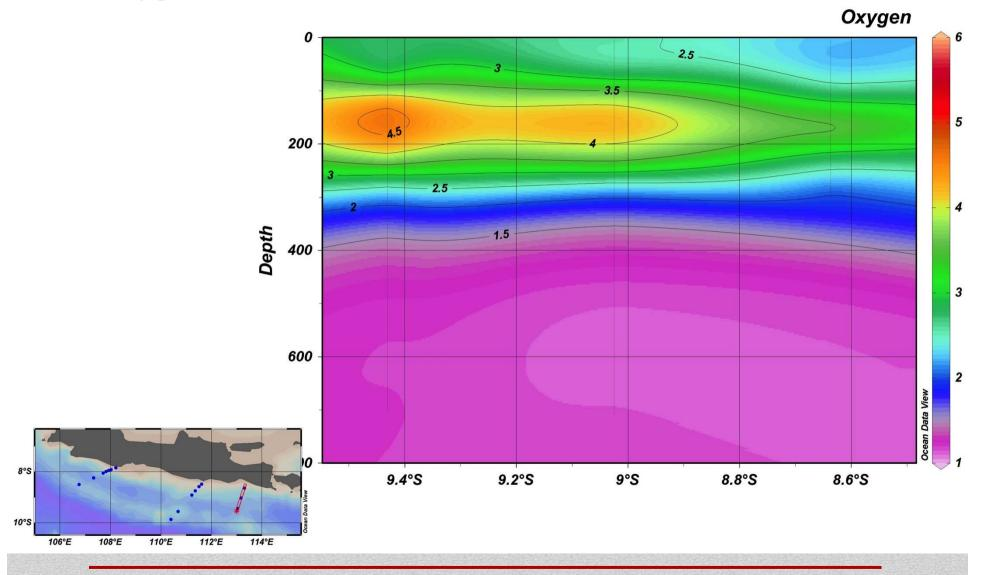


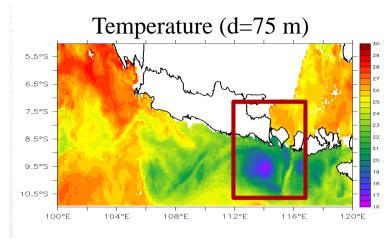
- Onset of dry season for Java
- Onset of upwelling
- Time window for salt industry
- High productive season off Java and Sumatra

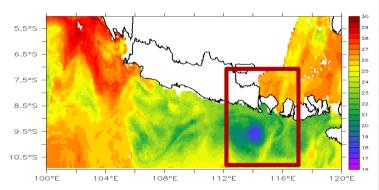


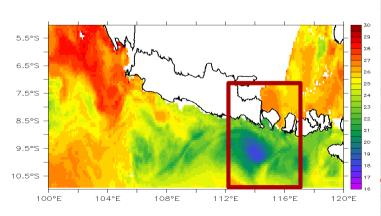
1st MOMSEI Cruise, 22 Sept – 1 Oct 2013 -5.5 Muara Baru 2013 Cruise Track -6 1700 1250 950 -6.5 750 500 -7 250 65 15 -7.5· -65 Latitude -500 -1000 -2000 -3000 -8.5 -4000 -5000 -6000 -9 Benoa -6575 -7000 -9.5· -8000 **VPRTrack** € B5 C3 Cruise Route -10 CTD Station -10.5 104E 105E 106E 107E 108E 109E 110E 111E 112E 113E 114E 115E 116E Longitude

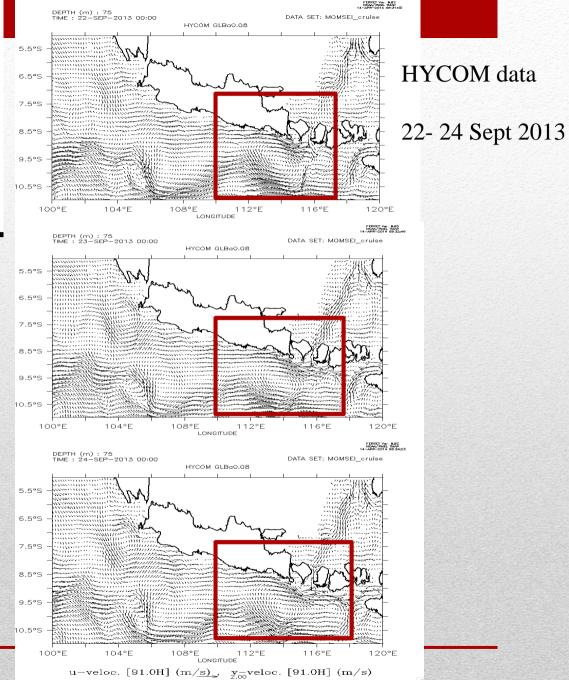
Oxygen Profile, Section C

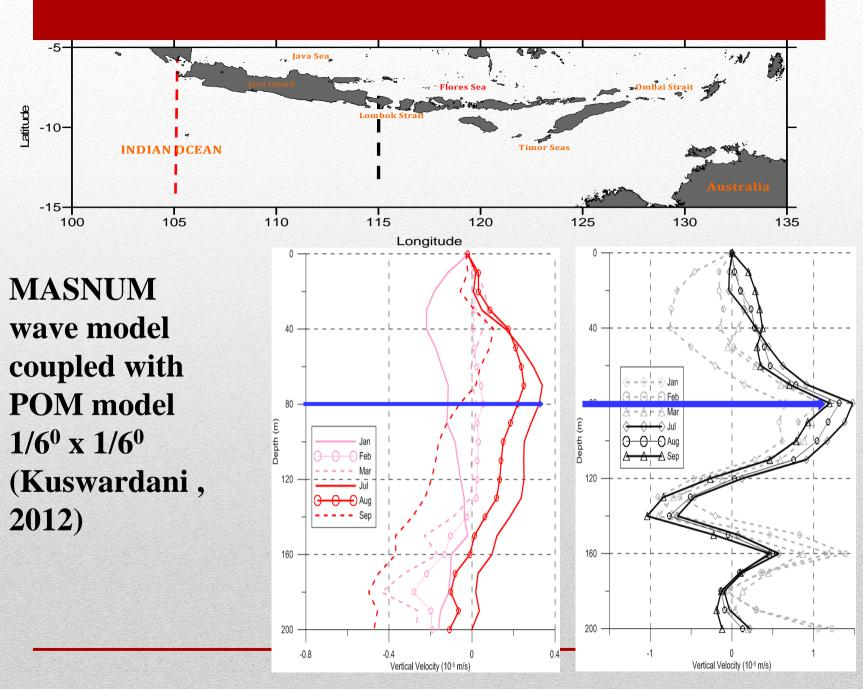








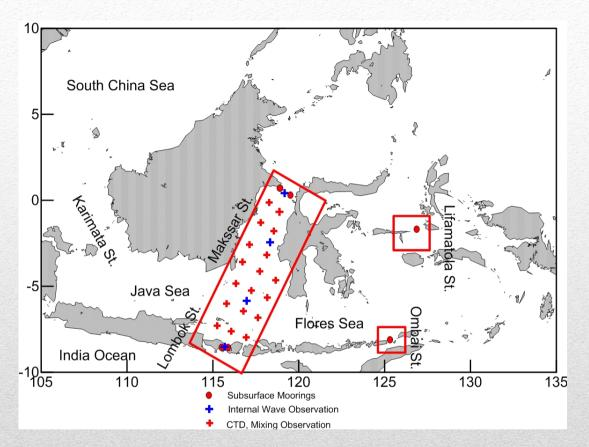





Vertical velocity profile (0 – 200 m)

- Eddies development structure
- 1. generated by the ITF outflow from Lombok strait?
- 2. Baroclinic instability from Lombok strait (jets?)? fully generated by wind? Small Ekman Pumping in eastern part
- 3. interact with SJC??

Questions



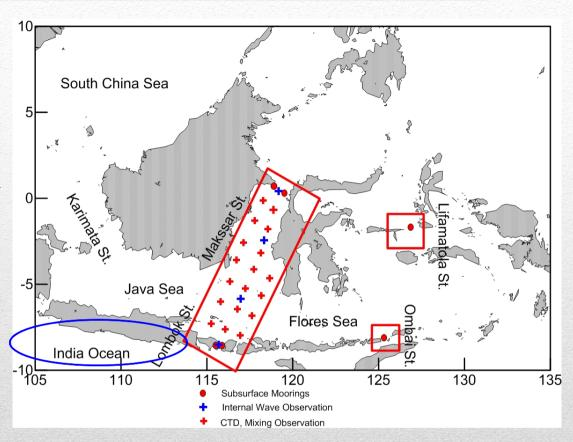
The Transport, Internal Waves and Mixing in the Indonesian Throughflow regions (TIMIT) and Impacts on Marine Ecosystem 2015 – 2018



Benthic Records of Marine Environment, Climate, and Ecosystem in the Eastern Indian Ocean since the Last Deglaciation (BENTHIC)

1st TIMIT Cruise
2nd MOMSEI Cruise

May/June and Oct/Nov 2015→ series cruises



Plan 2015



THANK YOU